4th Annual FOXRIVERSUMMIT

March 18, 2016

Rebecca Ewald
Waterford, Wisconsin



Karen Ann Miller Fox River Ecosystem Partnership, Illinois







### **Best Management Practices**

- \* Recreation
- \*Education
- \*Conservation
- \* Public Information
- \*Community Support
- \*Trail Maintenance
- \*Planning

### Established to:

- \*Encourage stewardship
- \*Increase access
- \*Supported by broad-based community partnerships



- \*Designated by the Secretary of the Interior or the Secretary of Agriculture
- \*Managed by a **local management entity** (local, state, or federal government agency; nonprofit organization; interagency organization)
- \*Property ownership remains.
- \*Not acquired by the National Park Service!



FREP Noon Network
August, 2014



Glacial Park, McHenry County Conservation District



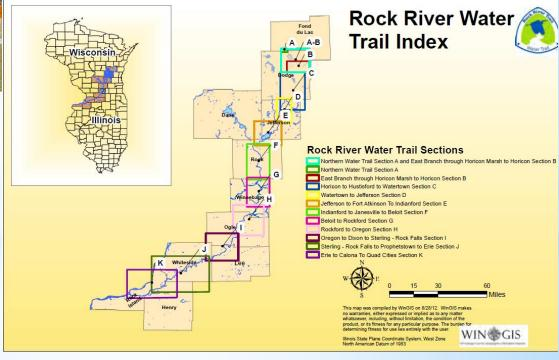


**Greg Farnham Coordinator** 



Friday, March 20, 201

7:30 a.m. to 4:30 p.m.



# FREP NPS National Water Trails Program Committee



#### **Participants**

- \* Algonquin
- \* Aurora
- \* Batavia
- \* Bird Conservation Network
- Fox Valley PD
- \* FREP
- \* Friends of the Fox River
- \* Girl Scouts
- \* IDNR
- \* Il Paddling
- \* KC Canoe Network
- \* KC Council of Mayors
- \* Kane DuPage Soil & Water Cons. Dist.
- \* Residents
- \* St. Chas. Canoeing Club
- \* St. Chas. Rowing Club
- \* Sierra Club



- •2007 First Impressions
- 2008 River Rhythms
- 2008 SEWFRC Grant Village Hall Stream Bank Stabilization
- 2008 Master Plan Amendment
- 2010 CLUE Group Report
- 2012 Begin Planning Efforts for River Redevelopment & Ten Club Park
- 2013 Whitford Park Stream Bank Stabilization
- 2014 Concept Plan for River Redevelopment & Ten Club Park





Partnership for Canoe/Kayak Launches 2015





### Goal 2: Work to Enhance Destination Appeal

### Objective A

Advocate for Destination-Enhancing Development

### **Tactic**

Support efforts to develop the Fox River Trail into a member of the National Water Trail System



- •Build a place people want to visit, and you'll build a place where people want to live.
- •Build a place where people want to live, and you'll build a place where people want to work.
- •Build a place where people want to work, and you'll build a place where business has to be.
- •Build a place where business has to be, and you'll build a place where people have to visit.

### IT ALL – AND IT ONLY – STARTS WITH THE VISIT, AND THAT VISIT STARTS WITH US.

Maura Gast- Irving CVB





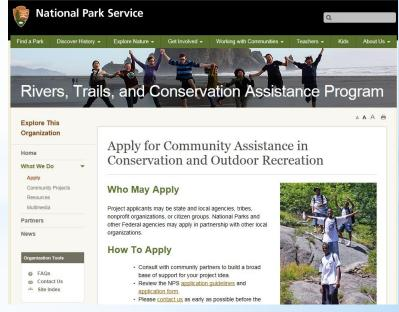


### Partners!





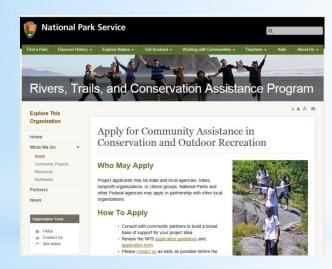

















### Application!



### Letters of Support

- FREP
- Village of Waterford
- City of Waukesha
- Racine County
- Racine County Economic Development Corp.
- Real Racine
- Southeast Wisconsin
   Fox River Commission
- Waukesha County









Accepted!



United States Department of the Interior NATIONAL PARK SERVICE Midwest Regional Office Wisconsin Field Office Rivers and Trails Program 626 East Wisconsin Avenue, Suite 400 Milwanke, Wisconsin 53202

9.B(MWR-P/RTCA) October 6, 2015

Ms. Karen Miller Fox River Ecosystem Partnership 719 Batavia Avenue Geneva, IL 60134

#### Dear Ms. Miller:

Thank you for your nerowed application for technical anniance from the National Pack Service ONE'S Revers, Trails and Connerwisch advantaces (PTCA) programs for Fixed Pace 2016. Although we have not recrued an approved bodget from Congress and the Penident, we would lake to confirm that your pulpication respecting assistance for the Hinosis and Wisconnia for Rever Water Tail Hinastiva ments our program goals and application crieria. Consequently, we have perliminarily accepted your application and fully expect to continue our assistance cone the budget in failly approved.

The Illinois and Wisconsin Fox River Water Trail project is a 223-mile, multi-dimensional project excomposing 11 counties and manuerous units of local government including municipalities, towns, and townships. The rever valley is repelement with rich resource including protected cap page. Native American and pioneer cultural sites, who nand rural landscapes, and recreation opportunation making the American and pioneer cultural sites, unben nand rural landscapes, and recreation opportunation making the American and pioneer cultural sites, unben nand rural landscapes, and recreation opportunation making the American sites of the Composition of the Compo

A water trail is an excellent vehicle for stewarding Fox River resources and improving the quality of life, health, recreation, safety, and eccotourism soling in course. Four application demonstrates an abundance of support for water trail planning and implementation including non-governmental organizations, governments and electrically consistent of the principle of the princi

You've requested our assistance assessing and engaging partners to work over the 223 river nuller, assistance in priority setting and consensus building, identifying community outseach, and participation strategier, and assistance in identifying potential flunding sources. To ve telestified twee related work in which you and the partners have been engaged as well as potential other partners who may help with mapping and data collection.



















### Core Development Team







Lost Valley



Waterford

### Core Development Team

### **Vision**



Mike Hoag

The Fox River Water Trail from Lisbon, Wisconsin, to the confluence with the Illinois River in Ottawa, IL provides suitable access to the public, to enjoy the quiet and active recreation, scenic beauty, abundant wildlife, and historic and cultural features. Communities along the Fox River embrace stewardship and public engagement to provide a sense of place.

















### Core Development Team

### Mission



Mike Hoag

The mission of the WI-IL Fox River Water Trail Core Development Team is to develop and support a sustainable 223-mile water trail along the Fox River.



















### Core Development Team

### Goals

- Develop the WI-IL Fox River Water Trail Action Plan using the National Water Trail System's best management practices and guidance.
  - \* Conduct an evaluation of access sites and locations for existing conditions and go a **gap analysis** to identify where new access sites may be needed.
  - \* Develop the WI-IL Fox River Water Trail map, website, and signage with information on access points; dams and other hazards; trip times; points of interest; historical, cultural, and natural features; and resources.
  - \* Complete and submit an application for **national designation** in the National Water Trail System.
  - \* Support the **enhancement and development** of access sites for all abilities as needed.



Mike Hoag



















### Core Development Team





Mike Hoag

- 2. Develop and promote an education component that recognizes the geologic and human history of the river and communities along the river, the cultural features, natural resources, and wildlife that visitors will encounter.
- 3. Protect and advocate for the environment and water quality of the Fox River and a program of promoting the Fox River environment and features.
- 4. Design a public planning process to engage communities and other stakeholders to develop and sustain the water trail.
- 5. Identify a sustainable oversight partnership to guide water trail implementation, including programming, maintenance, and promotion.



















### Core Development Team

### Outreach to Stakeholders



Mike Hoag

# Core Development Team http://www.foor/mercoperion receptal.htm March 15, 2016 Dear Fox River affiliate, We would like to introduce our team and share information about a multi-faceted, exciting project in you area. We are the Wisconsin-Illinois Fox River Water Trail Core Development Team, a group working to develop a water trail on the 22-sime Fox River Water Trail Core Development Team, a group working to develop a water trail on the 22-sime Fox River, from Wisconsin through Illinois. A water trail is a series of sustainable, marked access sites along a waterway which connects communities and increases awareness about the waterway. Ab state group met in play of 2015 to discuss submitting an application for a grant of technical assistance group are received in October, Trails, and Conservation Assistance Program; the technical assistance grant was received in October, Trails, and Conservation Assistance Program; the technical assistance grant was received in October, Simulated trails and the state of the water of the William of th

W I-IL FOX RIVER W ATER TRAIL

We welcome your participation and look forward to collaborating with you. In the meantime, please vis our web page: <a href="http://www.foxniverecosystem.org/trail.htm">http://www.foxniverecosystem.org/trail.htm</a> and share this information with others.

Sincerely,

Rebecca Ewald Co-Chair rewald@waterfordwi.org 262-534-7912 Karen Ann Miller, AICP Co-Chair millerkaren@co.kane.il.us

#### WI-IL Fox River Water Trail

Core Development Team

Jodie Andiff – Illinois Paddling Council Brium Daly – Chicago Metropolitan Agency for Planning Rebecca Ewald – Village of Waterford Wisconsin, Administratos Greg Farnham – Rock River Trail Initiative

Resetta Listena – V naoge of W navjoru W istorias, Atoministration

Greg Farnham – Rock River Trail Initiative
Rick Kania – Southeastern Wistorian Regional Planning Commission

Barb Messick – V illaw of W aterford Wistonian, Administrative Analysi

Karus Aun Miller - Fuce Riere Ecosystem Partnership; Kane Ganaty Illinois Development Department Tom Slawski - Southeastern Wisconsin Regional Planning Commusion; Fuce Riere Partnership Augis Tornes - National Park Service Riere; Tinili, and Commusion; Fuce Riere Partnership

















### Please join us!



Mike Hoag















